

# FEBRUARY 2015

PO Box 3561

El Paso, TX 79923-3561

www.kint98.com



Drone Maker DJI

Adds D.C. No-Fly Zone

DEBORAH D. MCADAMS / 01.28.2015 04:15 PM

### Firmware update prevents flight in restricted areas

**HONG KONG**—The DJI Phantom will soon land itself in downtown Washington, D.C., if it happens to lose GPS contact long enough to get in. DJI, maker of the popular Phantom drones, added Washington, D.C., to its list of restricted flight zones after one of their devices landed on the White House lawn this week.

"We are updating the no fly zones to include the D.C. metropolitan area in accordance with FAA guidelines," said Michael Perry, spokesman for the company. "This was in the works for a while along with a larger push for airport no-fly zones. We are pushing this out a bit earlier to lead in encouraging responsible flight."

The company announced Wednesday that it would release a "mandatory firmware update for the Phantom 2, Phantom 2 Vision, and Phantom 2 Vision+ to help users comply with the FAA's Notice to Airmen (NOTAM) 0/8326, which restricts unmanned flight around the Washington, D.C., metropolitan area."

The firmware update, vers. 3.10, will be released in the coming days and will add a 15.5 mile no-fly radius around downtown D.C. Phantom drones will not be able to take off or fly in the restricted airspace, DJI said. The system relies on GPS tracking to determine its airspace location.

"We have developed a flight-limitation system, that will prevent your Phantom from flying in restricted areas such as airports," Perry said in a YouTube video post last April, when DJI announced the system. "The update will download a global GPS database of restricted locations into your Phantom. This feature will only be active if your Phantom has a sufficient GPS signal, regardless of what mode you're flying in."

The no-fly zones mostly comprise airports divided into two categories. Category A encompasses large international airports. Airspace around Cat A airports is restricted within a five-mile radius, with takeoffs completely restricted within 1.5 miles. From 1.5 to five miles, an increasing height limit is imposed, starting with 35 feet at 1.5 miles and rising to 400 feet at five miles. The Vision or Ground Station app warns pilots if they are within 330 feet of a Cat A no-fly zone.

Category B comprises smaller airports where the restricted zone is 0.6 miles.

KTSM-TV

KVIA-TV

KRWG-TV

KBNA-AM/FM & KAMA-AM

KHEY-AM/FM, KPRR-FM & KTSM-AM/FM

KLAQ-FM, KISS-FM & KROD-AM

KPAS-FM-ALGIE A. FELDER CSBE

KINT98.COM
INTERNET RADIO NETWORK

BURST COMMUNICATIONS INC.- THOM JOHNSON

GIESLER BROADCASTING SUPPLY INC.

ENTRAVISION COMMUNICATIONS

SCMS, INC.-

TNT BROADCAST AND TELECOMMUNICATIONS CONTRACTORS, INC. -

KSCE-TV

RF Specialties of Texas
Dan Sessler.


KCOS-TV


KELP-AM
ARNOLD McClatchy.

MARSAND, INC.

Ho Tah Say. LLC














www.marsand.com tvcowboy@marsand.com PO Box 485 \* 6100 IH-35W Alvarado, TX 76009

Office: 817-783-5566 FAX: 817-783-5577

If the Phantom loses the GPS signal and flies into a zone restricted for takeoff, it will land immediately once the GPS connection is restored. The pilot will be able to control the drone until it's on the ground, except for flying it higher. It will also automatically descend to the approved height when in a height-restricted area. The default height (above ground) limit of the Phantom is 1,300 feet with GPS; 394 feet without. The default distance limit is one mile. These can be adjusted for local flight regulations.

"These extended no fly zones will include over 10,000 airports registered with the International Air Transport Association, and will expand no-fly zones to ensure they cover the runways at major international airports," the company said.

DJI said it continues to update the no-fly zone list according to local regulations, and is adding data to prevent drones from crossing international borders. Perry told *The Wall Street Journal* that the border restriction arose from a news story last week about Mexican authorities finding one of DJI's drones crashed in a supermarket parking lot carrying 3 kilos of meth. (The same story describes a different incident where a drone was found outside of a prison fence in South Carolina laden with cellphones, marijuana and tobacco.)

continues in page 5

#### SBE CHAPTER 38 OFFICERS

**CHAIRMAN** Antonio Castro SBE member # 11456. KFOX/COX retired Chief Eng. 800 Arredondo dr. El Paso. TX 79912 915-584-1220 home 915-525-8507 cell farahjac@sbcglobal.net

VICE CHAIRMAN Carlos Sosa SBE member # 26533 801 N Oregon St. El Paso, TX 79902 915-496-4444 Office csosa@ktsm.com

Treasurer Walter Hanthorn SBE member # 18307 KSCE TV 4461 Gen. Maloney El Paso, TX. 79924 915-269-7583 home 915-532-8588 office

Certification Committee: David Halperin.

Membership Committee: Antonio Castro Warren Reeves

Frequency Coord. Committee: Warren Reeves Owen Smith

Scholarship Committee: Rick Vilardell


Web Site Committee: Norbert Miles

Sustaining Membership: Antonio Program Chairman: Warren Reeves

Newsletter: Antonio Castro

EAS Chairman: David Halpering

**Executive Committee:** Antonio Castro Carlos Sosa Walter Hanthorn










www.krwg.org



800-634-8601

DAN GIESLER dan@gbs-giesler.com

www.gbs-giesler.com

## S.C.M.S., Inc.

Broadcast Sales & Service

NEW & USED

Buy/Sell/Trade

entals - Remotes/Emergence

Rentals - Remotes/Emergencies 10201 Rodney Blvd, Pineville,NC 28134 800/438-6040 Fax 704/889-4540

www.scmsinc.com



Ross Dahman President

Direct: 915.225.2499 Support: 915.832.0100 x3

ross.dahman@huntleigh.com

www.huntleigh.com

100 Stanton Tower - Downtown 100 N. Stanton Suite 700 El Paso, TX 79901 EL PASO, TX CHAPTER 38 MEETING MINUTE

DATE 1/13/2015 LOCATION: GRAND CHINA BUFFET

MEETING CALLED TO ORDER: 12:37 PM, BY ANTONIO CASTRO, THERE WERE 12 MEMBERS.

**REPORT OF THE SECRETARY**: MINUTES IN THE JANUARY NEWS-LETTER. ACCEPTED BY DAVID HALPERIN, SECOND BY CARLOS SOSA.

**REPORT OF THE TREASURER**: \$5,535.74 IN THE BANK. ACCEPTED BY MARIO JIMENEZ, SECOND BY JUAN BARRERA.

**REPORT OF THE CERTIFICATION COMMITTEE:** RECOMMENDED TO ATTEND THE WEBMINAR FROM SBE.

**REPORT OF THE MEMBERSHIP COMMITTEE:** INVOICES FOR LOCAL MEMBERS PRESENTED, WILL SEND FOR SUSTAINING MEEMBERS.

REPORT OF THE FREQUENCY COORDINATOR COMMITTEE: NO REPORT.

REPORT OF THE SCHOLARSHIP COMMITTEE: NO REPORT.

REPORT OF THE WEBSITE COMMITTEE: 1810 HITS AT THIS POINT

**REPORT OF THE EAS CHAIRMAN**: TEXAS AND NEW MEXICO EAS MONTHLY TEST CAME FINE, ALSO THE VERSION FOR iPOD

**REPORT OF THE PROGRAM COMMITTEE**: LOOKING FOR PRESENT-ERS.

**UNFINISHED BUSINESS: NONE** 

*NEW BUSINESS OR ANY ITEMS FOR THE CHAPTER INTERES:* ELECTION FOR OFFICIALS IN FEBRUARY MEETING

NEXT MEETING DATE AND LOCATION: FEBRUARY 10, 2015, NOON AT THE EL ARRIERO MEXICAN BUFFET, 4151 NORTH MESA

*MEETING ADJOURNED:* AT 13:05:00 PM. AND THEN THE PRESENTATION STARTS

#### **Note from the treasurer:**

FOR THOSE MEMBERS THAT HAVE NOT PAID, PLEASE BRING YOUR \$ 12.00 FOR THE 2015 MEMBERSHIP RENEWAL, EITHER CASH OR CHECK.



EDDY VANDERKERKEN, general Manager of SOURCERER was our host for the great January presentation. It was at the Grand China Buffet, Sunland Park.

There is no presentation for this month because we need to have Our regular chapter meeting and one of the major issues is the election of new officials.

Please, members, we must be Present in order to select and elect Chairman, Vice Chairman and Treasurer positions.

We urge the presence of former Election Tellers (three at least).

See you at EL ARRIERO Mexican buffet, 4151 N. Mesa (at the MESA INN)

**TUESDAY FEBRUARY THE 10th At NOON (12:00 PM)** 













A DJI Phantom was found on the grounds of the White House early Monday morning after an enthusiast crashed it there. The pilot, an employee of the National Geospatial-Intelligence Agency, according to <u>WSJ</u>, called the Secret Service and explained the crash was in intentional, <u>The Washington Post</u> said. President Obama nonetheless said more drone regulations were needed.

"The drone that landed in the White House you buy in Radio Shack," he said in a CNN interview.

Drones are currently regulated by the Federal Aviation Administration as model aircraft and legally cannot be used for commercial purposes. Congress has ordered the FAA to craft specific rules for commercial drone applications by September. Several exemptions have already been granted, including use in TV and film production (though not specifically covering television news). Based on these exemptions, the rules may require a licensed pilot at the controls, much like manned flight.



<sup>-</sup> See more at: http://www.tvtechnology.com/news/0086/drone-maker-dji-adds-dc-no-fly-zone/274315#sthash.CtOZAIMz.dpuf